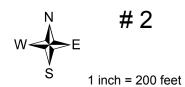

This aerial imagery is made available for information purposes only, without, AND SAWS EXPRESSLY DISCLAIMS, ANY EXPRESS OR IMPLIED REPRESENTATION, ASSURANCE, WARRANTY OR GUARANTEE, that it is complete or correct or that it represents a true, or approximately true, picture of the conditions to be encountered at the proposed job site or the actual route of the proposed line. This aerial imagery is not part of the Contract Documents and should not be relied upon by contractor for purposes of preparing its bid. "










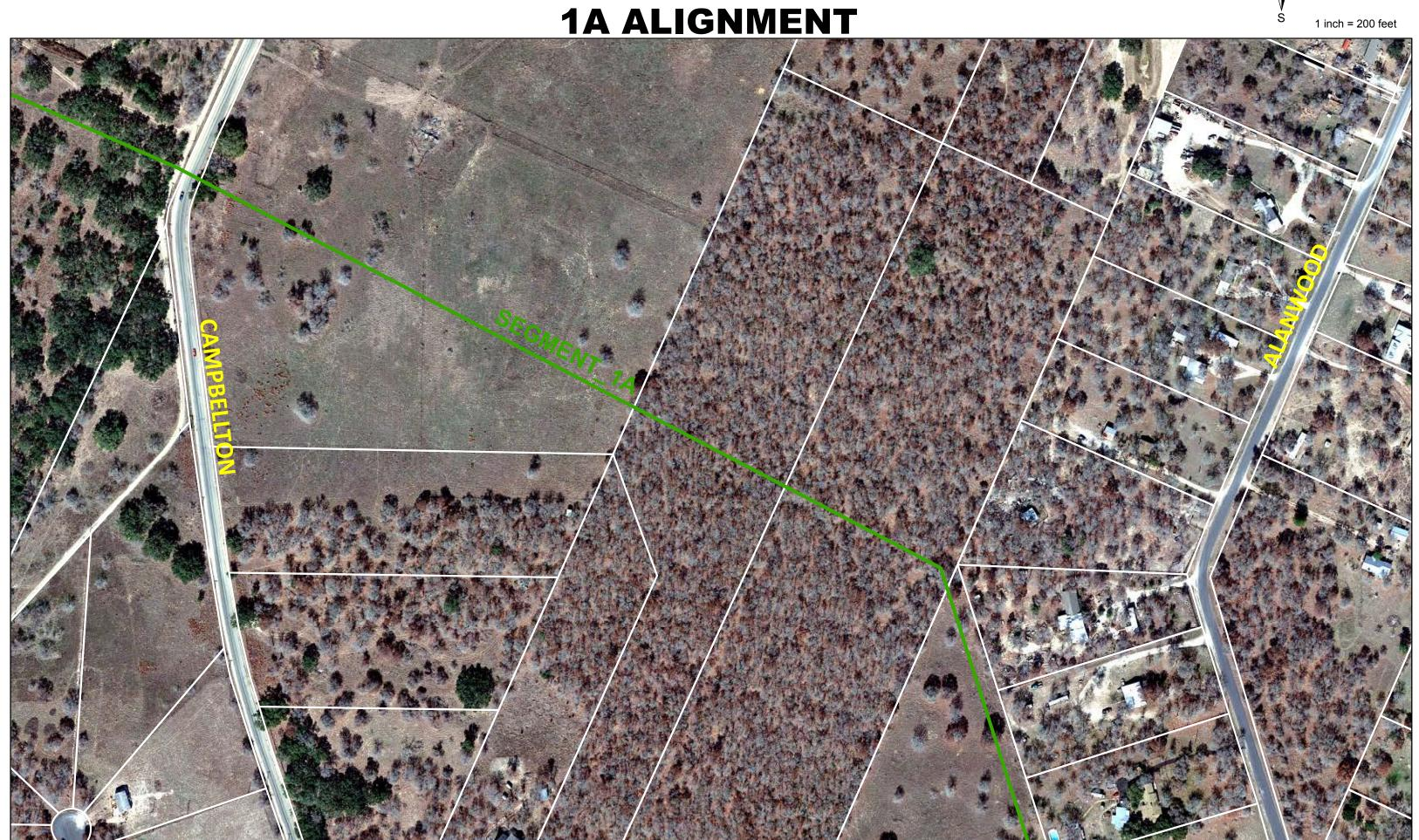




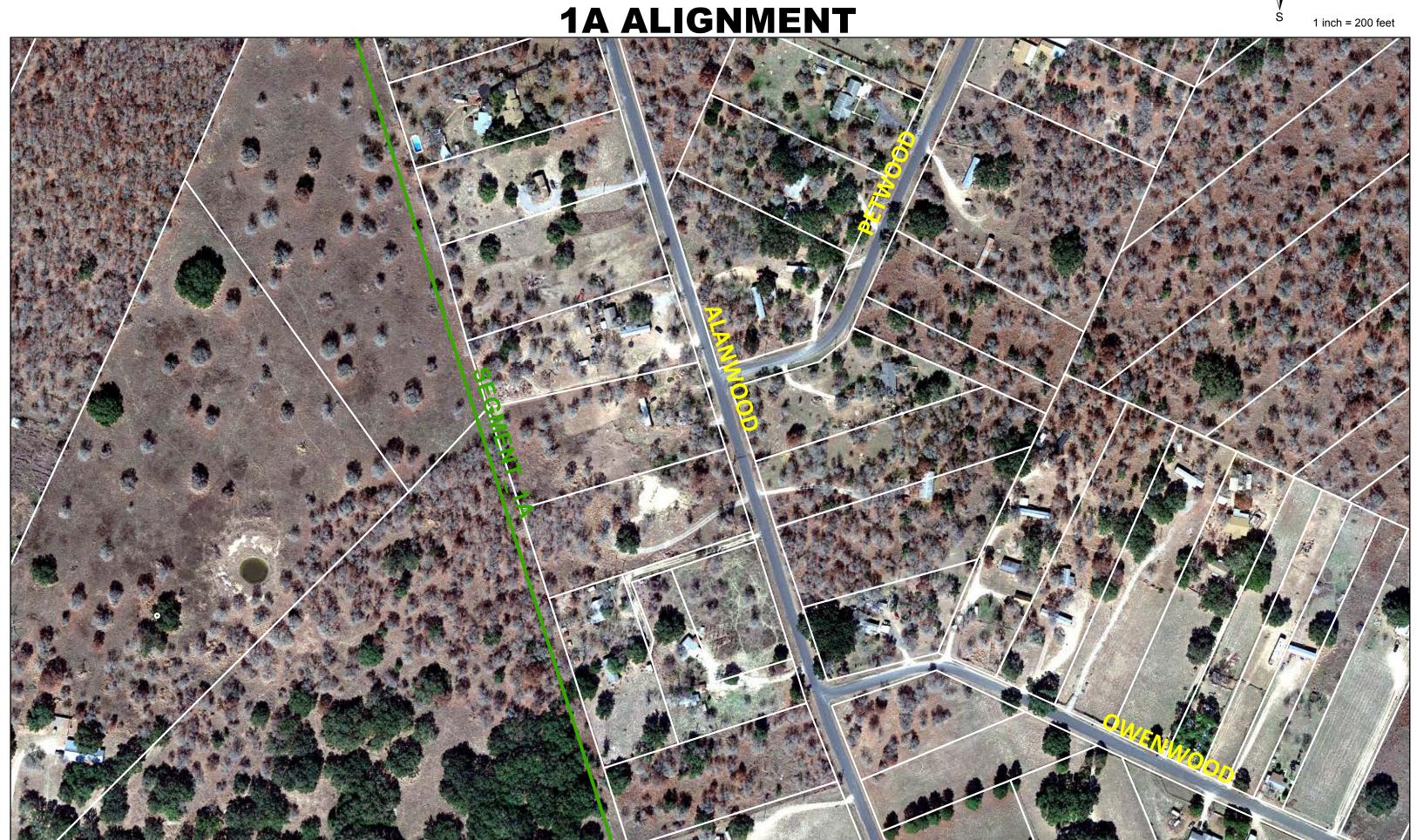


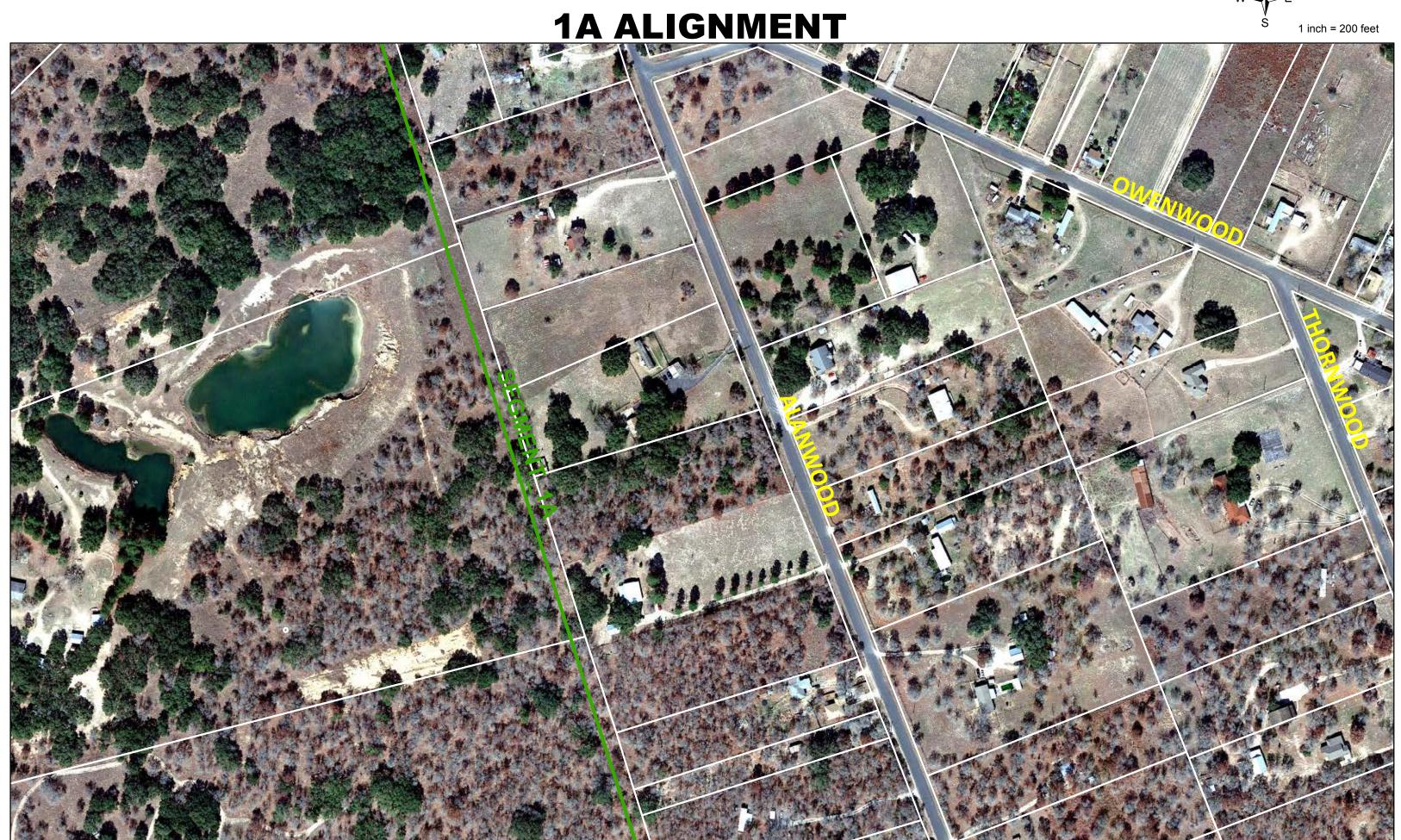


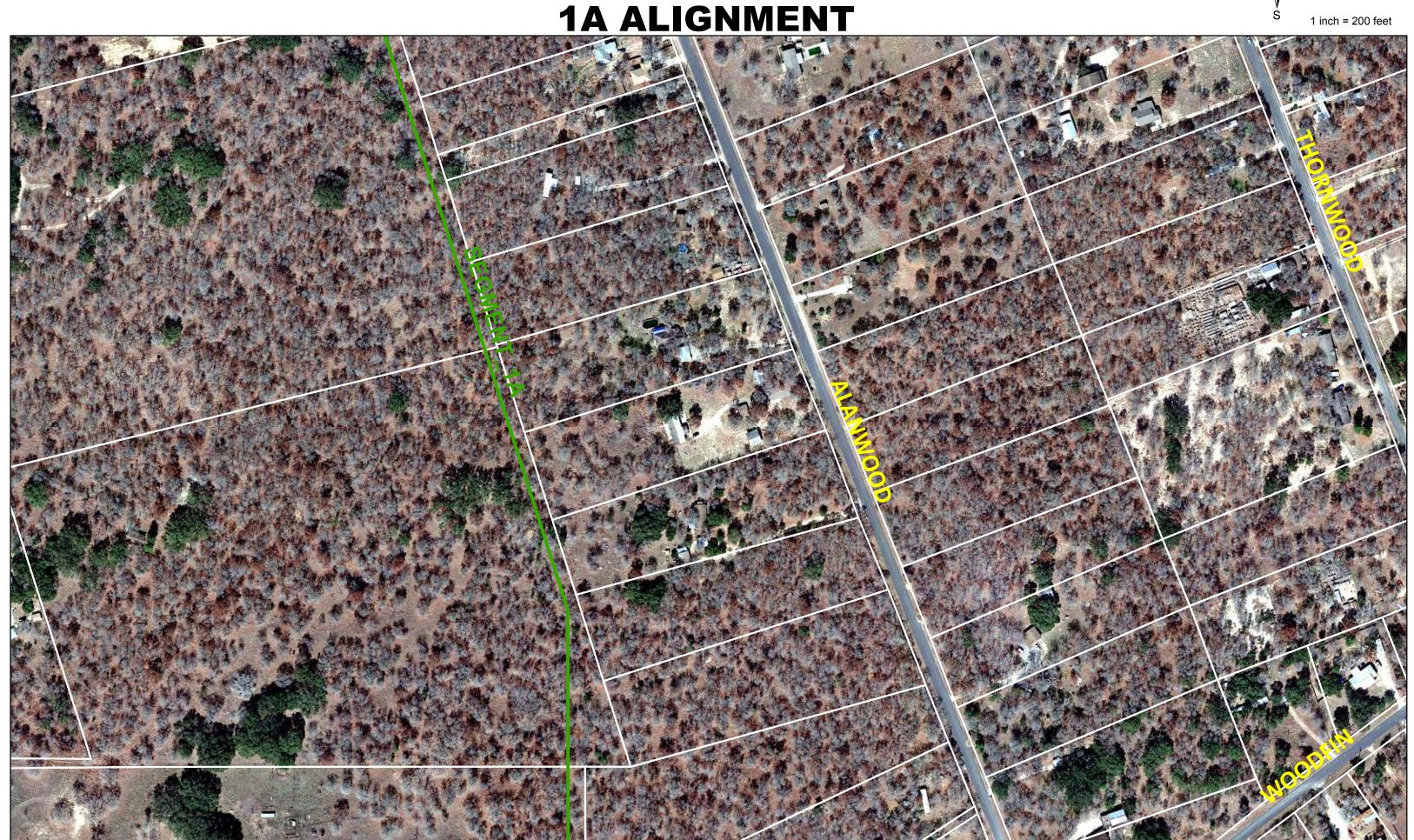




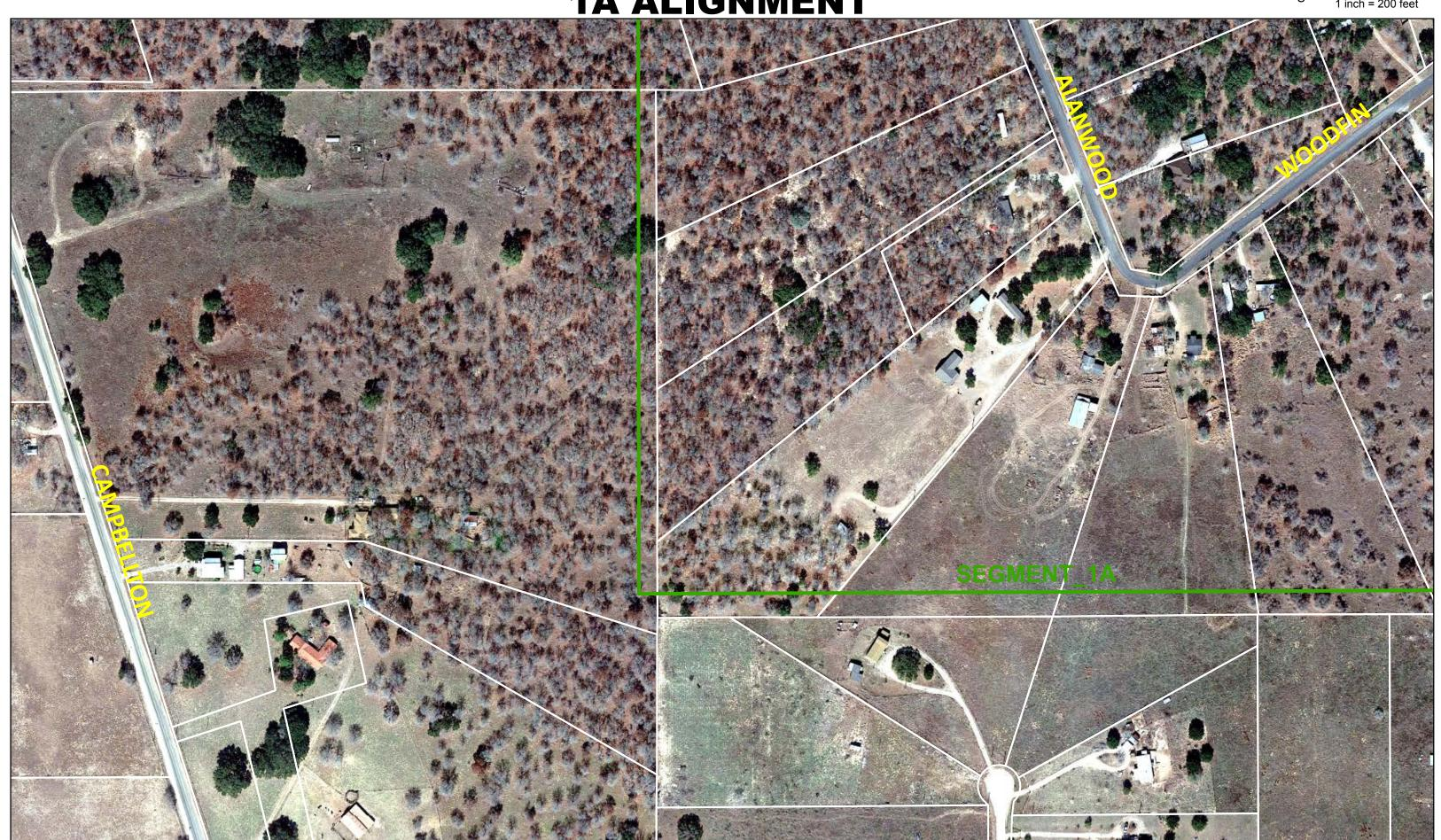
### W E

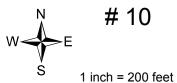


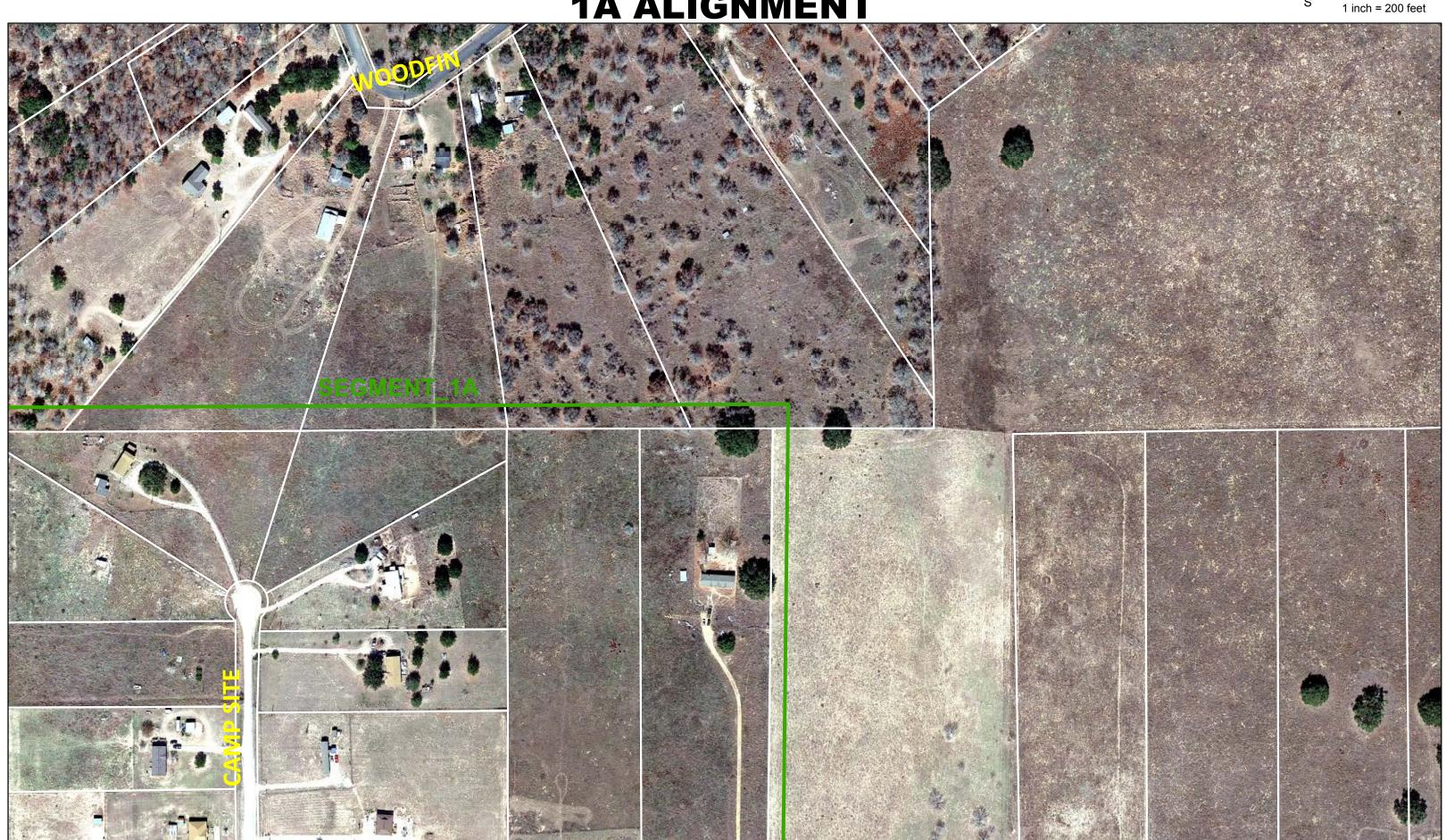




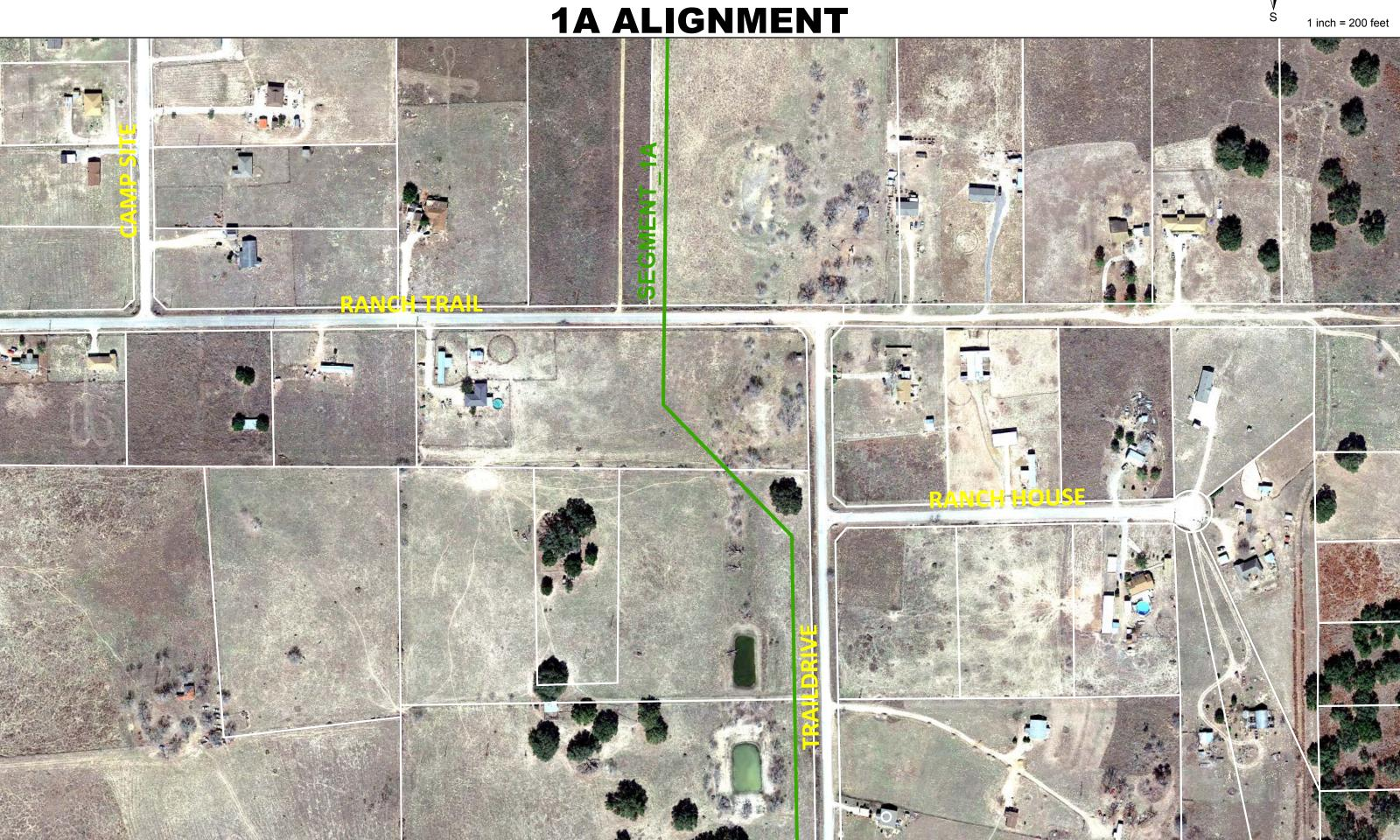


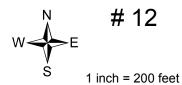


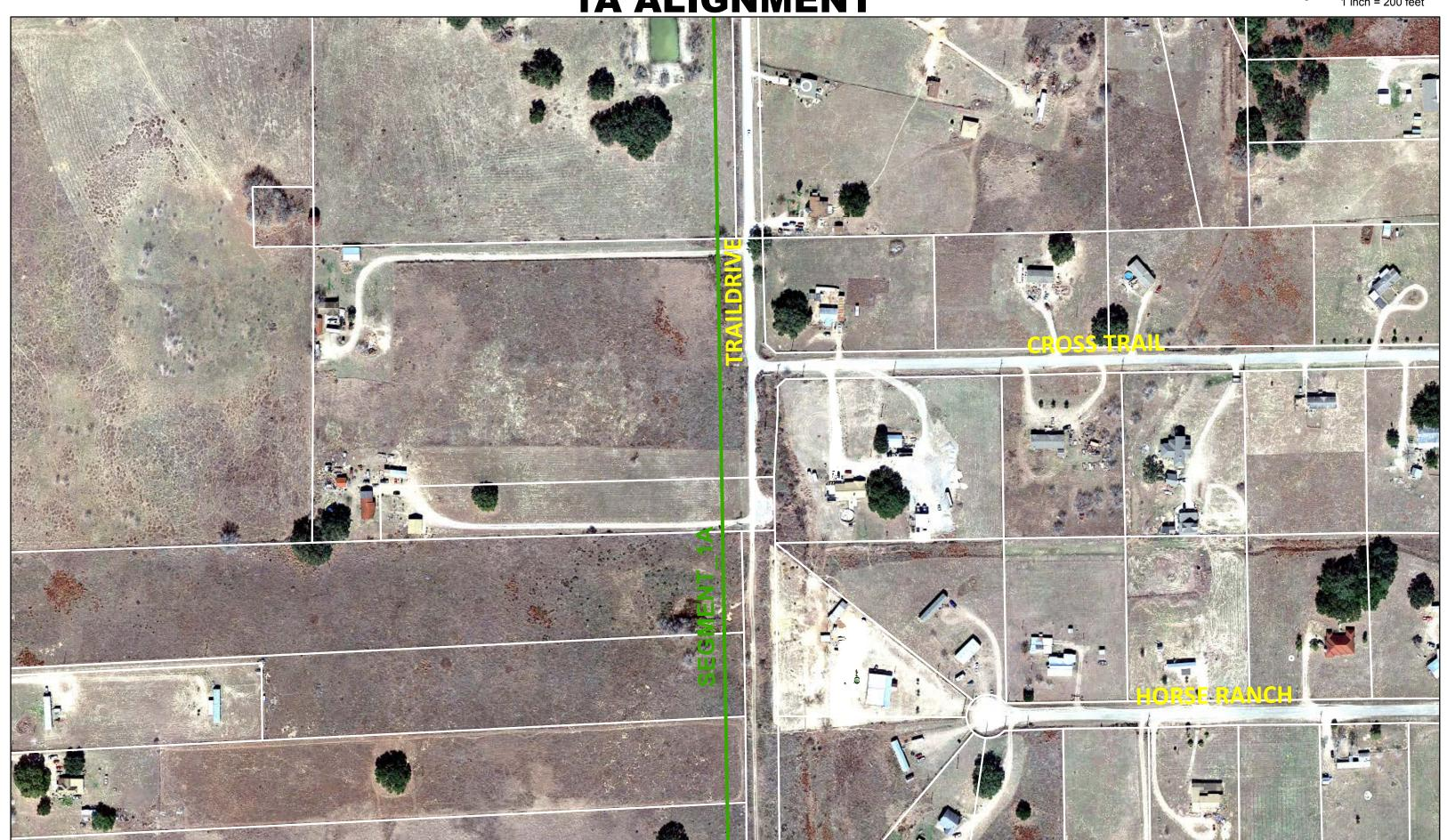




W







**1A ALIGNMENT** 



